



















Map Standards Update

Jamille Robbins & Tatia L. White

July 2019

WHY??

Consistency

Streamline/Efficient Review Time

New Design Elements/Concepts

Reduce the Number of Mapping Products


Concepts vs Alternatives

- Concepts
 - an abstract idea; a general notion
- Alternatives
 - one of two or more things, courses, or propositions to be chosen

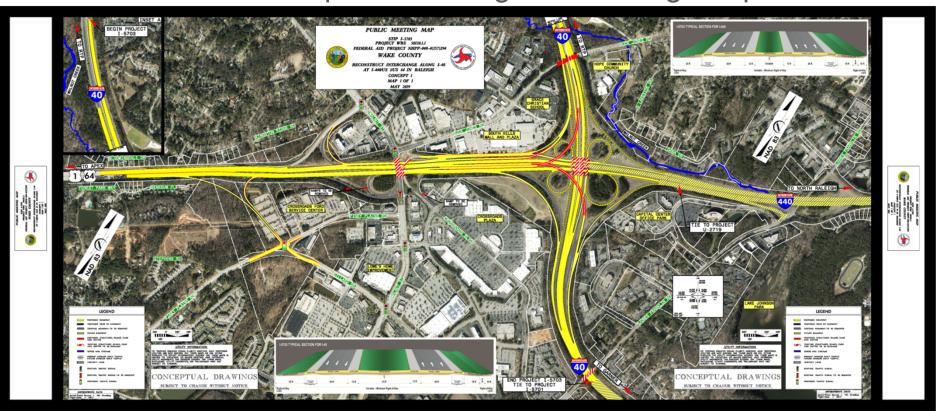
Informational Concept Boards/Maps

- Conceptual Maps
 - Preliminary Outreach Effort
 - Simple
 - Project Impacts Not Predetermined

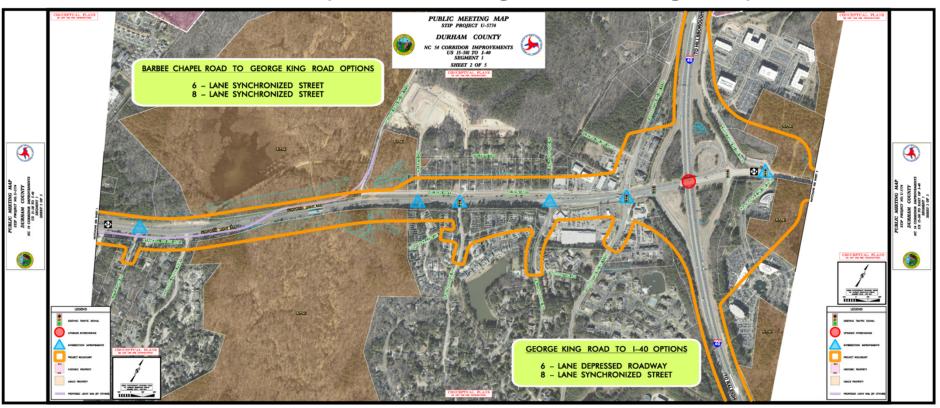
Proposed Products



Proposed Products





Proposed Products



Proposed Products








Proposed Products

- Public Meeting/Public Hearing Maps
 - Preliminary or Secondary Outreach Effort
 - More In Depth Design Detail

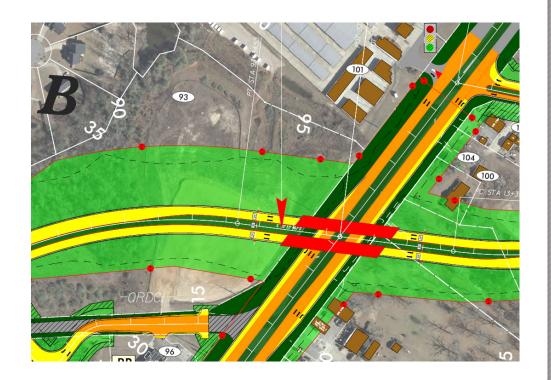
Legend

- WHAT HAS CHANGED?
 - Many of the same items
 - New or refined items
 - Special Cases



Opaque vs. Translucent

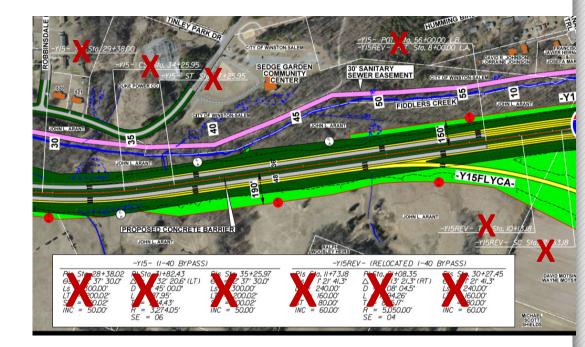
- Pavement, structures
 and existing right of way
 are still opaque
- Proposed right of way and easements, major utility
 easements, Railroad Right of Way, etc. are translucent



Horizontal Design Information

Curve Data, control stations,bearings, begin/endconstruction???

Show only the alignment, tick
 marks and 500' station labels



Street Names & Landmarks

- Street names have the appearance of actual street signs
- Landmarks help to orient the public to the area (subdivisions, schools, hospitals, local places of interest).

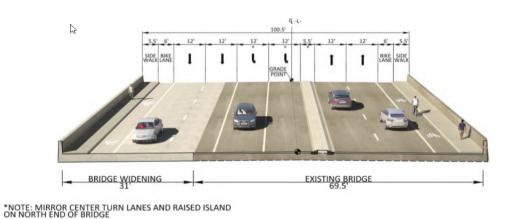


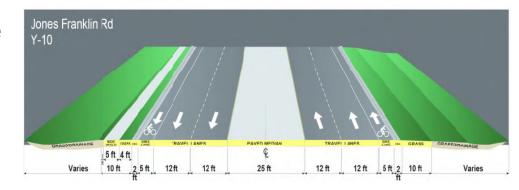




3D Typical Sections

- Provides a different perspective
- Easier to digest by the public
- Ability of firms to generate?



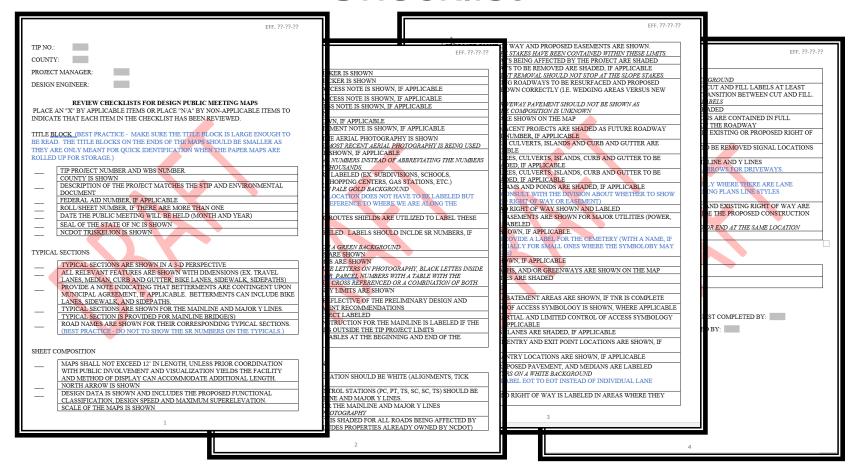




PROPOSED SANDY RIDGE ROAD - TYPICAL SECTIONS

14

Checklist



Guides/Best Practices

PROPERTY OWNER NAMES ARE SHOWN

NOTE: OPTIONS ARE WHITE LETTERS ON PHOTOGRAPHY, BLACK LETTERS INSIDE A WHITE BACKGROUND, OR PARCEL NUMBERS WITH A TABLE WITH THE PROPERTY OWNER NAMES CROSS REFERENCED OR A COMBINATION OF BOTH.





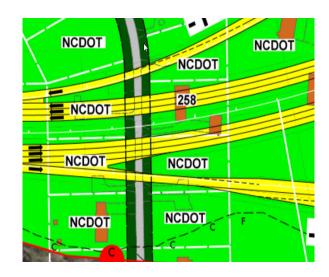


Guides/Best Practices

LANE LINES SHOWN

BEST PRACTICE – SHOW LANE LINES ONLY WHERE THERE ARE LANE ARROWS OR USE THE PAVEMENT MARKING PLANS LINE STYLES THROUGHOUT THE MAP.







Outcomes/Benefits

Public Perception

- Transparency
- More Public Buy-in

Saves Staff Time (Consultant and DOT)

Minimizes confusion

Questions?

Thank You!

Jamille Robbins jarobbins@ncdot.gov

Tatia White tlwhite@ncdot.gov